

Wed 31 March 2021

Local Roads and Community Infrastructure Fund (LRCI) Round 2.

Council will be considering the Local Roads and Community Infrastructure (LRCI) fund, round 2 at a special meeting <u>Thu 1 April 2021</u> commencing <u>6pm</u> at the Council Chambers.

The LRCI fund round 2 has allocated \$747,839 to eligible projects which are capable of being completed by the <u>31 December 2021</u>.

Councillors will assess potential projects against the criteria and the current level of project planning and understanding. Eligible projects for consideration by the Australian Government include:

- Completion of Full scope of Back Line Road Footpath at Forest
- Virtual Fencing roadkill mitigation for Woolnorth Road
- King Park, Stanley Car Park entrance relocation
- Green Point Road (Marrawah) Pavement Rehabilitation
- Rennison Road (Togari) Pavement Rehabilitation
- Dog Management Signage
- LED event tree lights Smithton

The agenda for the Special Meeting:

https://www.circularhead.tas.gov.au/ data/assets/pdf_file/0040/867298/20210401-Special-Council-Meeting-Agenda.pdf

"All projects are important to different members of our community. The Councillors will review each project and the LRCI fund criteria then submit their agreed-on projects for the Australian Government Department's consideration," Circular Head mayor Daryl Quilliam said.

Drafted by	Jo Dilorenzo - Comms Officer	
Fact Checked by	Matthew Saward – Director	
Approval for Media Release	Scott Riley - GM	

Media Enquires to comms@circularhead.tas.gov.au

Some more details about the projects is included on the following pages.





King Park Stanley Car Park entrance relocation

Re-locate park vehicular entry to improve safety of the access intersection at Green Hills Road, Rougement St and Harrisson Terrace.

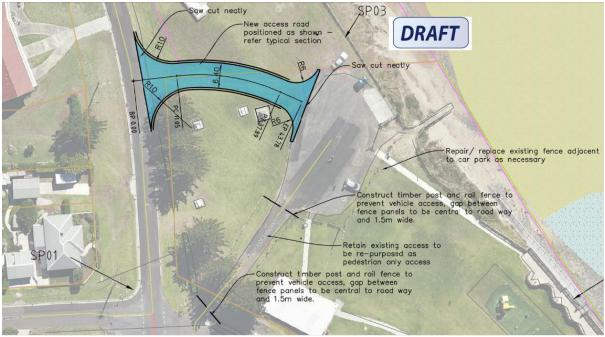


Figure 1 - King Park Carpark Access Reconfiguration





Completion of Full scope of Back Line Road Footpath at Forest

Complete the full length of works for a footpath on the southern side of Back Line Road, Forest completing the work which was commenced under round 1 of the LRCI fund.



Figure 2 – Back Line Road, Forest Footpath Full Scope of Works





MEDIA RELEASE

Virtual Fencing roadkill mitigation for Woolnorth Road

Council is seeking funding to extend the virtual fencing roadkill mitigation that has been trialled in the Woolnorth area during 2018.

This project will form part of a broader suite of measures involving groups such as the Cradle Coast NRM, Save the Devil Project and other agricultural industry partners to reduce roadkill. A focus of the measures is to help protect Tasmanian Devil population in the area.



Figure 3 Virtual Fencing Roadkill Mitigation





LED lights. On tree corner Emmett and King Streets, Smithton

The tree is decorated annually with Christmas Lighting. It is proposed to seek funding to install permanent lighting which will be able to be used for various events all year round, as well as avoiding the annual costs associated with fitting and removing the current lighting.



Figure 4 - Concept of LED event Lighting





Dog Management Signage

Funding is being sought for signage which makes it easier for people to understand what places dogs are allowed on lead, off lead, or are prohibited.

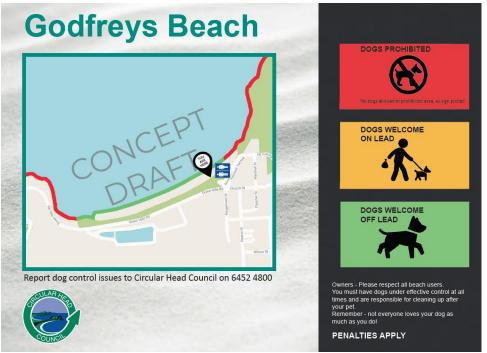
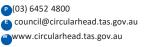


Figure 5 - Dog Management Signage Concept





MEDIA RELEASE

Rennison Road, Togari and Green Point Road, Marrawah

Funding is being sought to rehabilitate the pavement of each of these roads.

